Carlos C. PORTFOLIO

PORTFOLIO





Carlos C. BIM Manager / APM

Skill Set

Team management, analytical thinking, construction industry knowledge, communication, detail-oriented, budgeting and estimation and 3D coordination.

Education

Los Andes University 2019 - 2021 Master of Architecture

Pilot University2011 - 2016
Bachelor of Architecture

Additional Courses

Project Management..
Columbia University (MOOC). 2024
BIM Coordinator.
Naska . 2021
BIM Advanced Coordination.

Autodesk Online Certification. 2021

Software

AutoCAD SketchUp Revit Photoshop

Navisworks ASANA ClickUp Smartsheet

BlueBeam Teams M. Office

Languages

Spanish | Advanced) (English | Advanced





ENG BIM | Project Coordinator - Job Captain | 2022 - On going

- Headed a team focused on developing accurate electrical models for Data Centers, maintaining a keen eye on quality and project compliance.
- Efficiently managed project timelines through meticulous scheduling, optimizing resource allocation to ensure timely progress.
- Fostered strong client relationships by effectively communicating technical details, addressing inquiries, and providing insightful analysis of client data.
- Leveraged client information for comprehensive analysis, proposing optimized solutions and streamlining data management to enhance overall project efficiency.

Consulting & Project Management | BIM Coordinator | 2018 - 2021


- Proficient in end-to-end BIM methodology implementation, overseeing conceptualization, criteria, and detailed design phases to ensure comprehensive project development.
- Successfully established and executed BIM Execution Plans, demonstrating expertise in 3D coordination and conducting thorough clash detection tests using advanced tools like Navisworks and Dynamo.
- Demonstrated leadership by managing teams of up to 4 designers, actively improving their proficiency in digital tools, fostering collaboration, and contributing significantly to overall project efficiency.



TAC | Architectural Designer | 2017 - 2018


- Managed the 3D model department, overseeing training and guidance for entry-level staff in utilizing 3D software, including SketchUp, 3ds Max, and Revit Architecture.
- Held responsibility for supervising, reviewing, and approving drawings for both greenfield and brownfield projects, with a specific emphasis on maintaining high-quality standards and efficient planning.
- Provided expertise in creating 3D realistic visualizations using advanced rendering tools such as Corona Render, Vray, and Lumion, contributing to enhanced project presentations and stakeholder understanding.


PROJECTS











GAFAM Data Centers 2023

01

O2 City Council 2021

Punta Betín 2019 O4 Cultural City



GAFAM Data Centers

2023



Brief description: In recent years, I have coordinated various projects for companies within the GAFAM (Google, Apple, Facebook, Amazon, Microsoft) group. Due to confidentiality agreements, I can't disclose proprietary information. Simultaneously, I have contributed to diverse projects across sectors like universities, hospitals, and retail.

Location: Various, USA.

Duration: 2 years

Created with: Revit, Navisworks, ASANA, ClickUp

Team: ENG BIM





City Council

2021

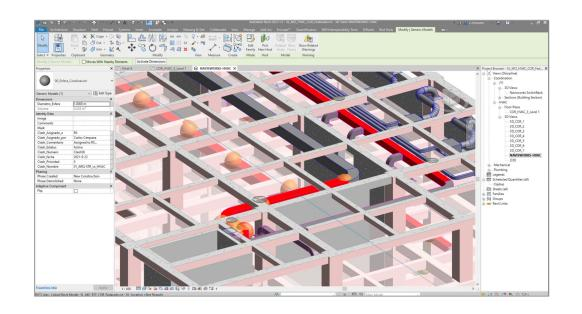
Brief description: I actively contributed to the development of the BIM Model for the City Council building located in Perú. My responsibilities encompassed various facets of the BIM phases, wherein I played a key role in developing BIM plans and orchestrating coordination among diverse disciplines throughout the entire process.

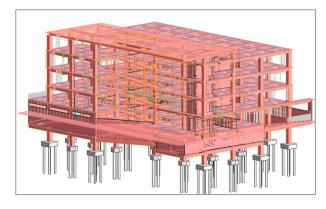
Location: Perú. Duration: 1 year

Created with: Revit, Navisworks

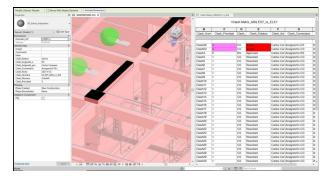
Team: Consulting & Project Management







Structural Model





03

Punta Betín

2019

Brief description: I played a pivotal role in the successful realization of the Punta Betín Residences, a 25-story building. Employing a BIM environment, we meticulously planned the project before embarking on the two-year construction phase. The outcome was not only a financial success but also adhered to the projected timeline.

Location: Santa Marta, Colombia

Duration: 2 years 6 months

Created with: Revit, SketchUp, Navisworks **Team:** Consulting & Project Management







Brief description:

In overseeing the Punta Betín Residences project, I encountered and successfully addressed challenges during the construction phase. Leveraging the BIM model, we strategically tackled issues that arose, utilizing labeled components loaded with manufacturer details and expiration dates. This meticulous approach not only facilitated effective problem-solving but also enhanced the overall organization of the installation process.



04

Cultural City


2017

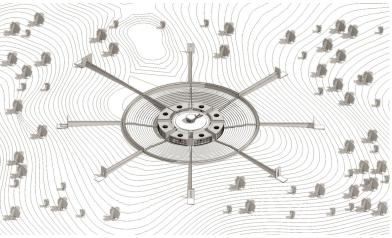
Brief description: Engaged in a project situated in Portugal, it emerged from participation in an architectural competition. Our proposal featured the integration of a venerable dolmen as a symbolic centerpiece. The design showcased a dynamic composition, characterized by a robust centrifugal force, fostering concealed passages that seamlessly connected distinct parts of the building.

Location: Portugal **Duration:** 3 months

Created with: Revit, SketchUp, Corona

Team: TAC







Thank you for exploring my portfolio!

INTELLECTUAL PROPERTY RIGHTS: Unless otherwise indicated, the content showed is our property and all designs, audio, video, text, photographs and graphics on this Portfolio (collectively, the "Content") and the trademarks, service marks, and logos contained therein (the "Marks") are owned or controlled by Better-Pros or licensed to us, and are protected by copyright and trademark laws and various other intellectual property rights and unfair competition laws of the United States, foreign jurisdictions, and international conventions.

<u>Copyright:</u> All rights reserved. All copyright and other intellectual property rights in all text, images, sound, software and other materials on this site are owned by Better-Pros or are included with permission of the relevant owner.